

# W&M ScholarWorks

Virginia Marine Resource Bulletin

Virginia Sea Grant

8-12-1971

## Marine Resource Information Bulletin Vol. 3, No. 14

Virginia Sea Grant

Virginia Institute of Marine Science

Follow this and additional works at: https://scholarworks.wm.edu/vimsmrb


Part of the Aquaculture and Fisheries Commons

### **Recommended Citation**

Virginia Sea Grant and Virginia Institute of Marine Science, "Marine Resource Information Bulletin Vol. 3, No. 14" (1971). *Virginia Marine Resource Bulletin*. 141. https://scholarworks.wm.edu/vimsmrb/141

This Book is brought to you for free and open access by the Virginia Sea Grant at W&M ScholarWorks. It has been accepted for inclusion in Virginia Marine Resource Bulletin by an authorized administrator of W&M ScholarWorks. For more information, please contact scholarworks@wm.edu.

## MARINE RESOURCE INFORMATION



### WEEKLY OYSTER SPATFALL ON SHELLSTRINGS JULY-AUGUST 1971

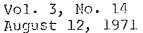
Spat counts are obtained from oyster shells strung on wire and suspended from stakes at collecting areas on public and private oyster beds. The number of spat which set in one week on the smooth side of each shell on the shellstring is tabulated.

Using the number of spat counted on shells during each week of the spawning season, it is possible to estimate the potential of a particular area for receiving a "strike" as well as predict the week the strike will occur.

The following table presents the current weekly spatfall in various Virginia rivers. No spatfall was observed for stations in the Potomac ' River and tributaries during the period from July 19 to August 2, 1971. Questions concerning spatfall should be addressed to Dexter Haven, Virginia Institute of Marine Science, Gloucester Point, Virginia 23062.

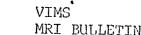
SPAT PER SHELL	2 TO 10 S	PAT PER PAT PER SPAT PER		PCOR SET FAIR SET GOOD SET	
Na an	July 6	July 12		· · · · · · · · · · · · · · · · · · ·	
JAMES RIVER	to July 12	to July 19	to July 26	to Aug. 2	
Brown Shoals	0	0	0	• 2	
Wreck Shoals	0	0	0	.1	
Horse Head	0	0	0	0	
Point of Shoals	0	0	0	0	
Deepwater Shoals	0	0	0	0	
	July 6 to	July 13 to	July 20 to		
YORK RIVER	July 13	July 20	July 27	Aug. 3	
VIMS Pier	0	0	.1	. 2	
Clay Bank	0	0	0	0	
Foxes Creek	0	0	0	- 0	
	July 9	July 1.6	July 23	July 30	
	to	to	to	to	
NANSEMOND RIVER	July 16	July 23	July 30	Aug. 6	
Nansemond Ridge	0	0	0	.6	
Larken's Rock	0	0	0	9.2	
Half Pone	0	0	0	6.2	
		Continued on page 3			

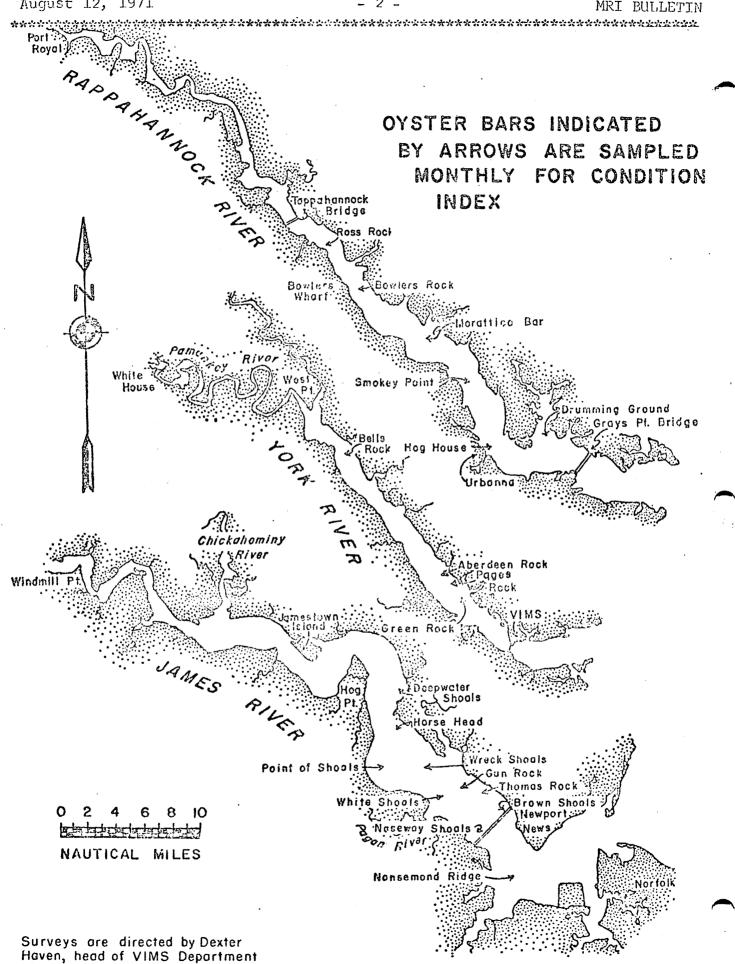
MARINE RESOURCE INFORMATION



of Applied Biology.







Vol. 3, No. 14 August 12, 1971

P

\*

SPAT PER SHELL COUNTS - Continued

	July 6 to	July 13 to	July 20 to	July 27 to
MOBJACK BAY AREA	July 13	July 20	July 27	Aug. 3
North River 1 Head 2 Black Water Creek 3 Cedar River East River 4 Head	0 0 0 2.2	1.8 0 0 .9	.1 0 0	•1 0 0
5 Put-In-Creek 6 Mouth 11 Williams Wharf	0 0 0	.3 .1 .1	0 0 0	•4 0 •2
	July 6 to	July 13 to	July 20 to	July 27 to
NEW POINT COMFORT	July 13	July 20	July 27	Aug. 3
<ul><li>7 Pepper Creek</li><li>8 Dyer Creek</li><li>9 Horn Harbor</li><li>10 Winter Harbor</li></ul>	0 .1 1.1 0	.2 0 0 0	.2 .1 0 .1	0 .6 0 0
PIANKATANK RIVER	July 6 to July 13	July 13 to July 20	July 19 to July 26	July 26 to Aug. 2
<ul> <li>A Milford Haven</li> <li>B Lillys Neck</li> <li>C Point Breeze</li> <li>D Three Branches</li> <li>E Iron Point</li> <li>F Island Bar</li> <li>G Ginney Point</li> <li>H Twiggs</li> <li>I Ferry Point</li> <li>J Hill Bay</li> <li>K Stutts Creek</li> <li>L Burton Point</li> </ul>	0 0 8 4.1 5.0 25.9 0 1.6 0 0	.2 0 .1 4.5 2.3 1.3 1.9 .8 .5 0 .3	0 0 0 .6 .7 1.8 .7 .8 0 0 0	0 0 .1 .5 4.5 2.2 3.4 .7 0 .1 0 .9
GREAT WICOMICO	July 5 to July 12	July 12 to July 19	July 20 to July 27	July 22 to Aug. 2
<ul> <li>a Off Mill Creek</li> <li>b Off Cranes Creek</li> <li>c Off Fleet Point</li> <li>d Off Cockrells Creek</li> <li>e SW Haynie Point</li> <li>f Off Shell Creek</li> <li>g Glebe Point</li> </ul>	0 .5 0 2.6 20.0	0 0 0 .2 .4 0	0 0 0 0 0 0 0	0 0 0 0 .2 0 0
	July 5 to	July 14 to	to	to
RAPPAHANNOCK RIVER	July 12	July 21	July 27	Aug. 4
Grays Point	0	.4	0	4.6

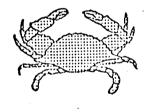
#### CERTIFIED CRAB MEAT PLANTS IN VIRGINIA\*

The following crab meat plants have been added to the list of plants certified by the Virginia Department of Health. All certificates expire March 31, 1972 unless cancelled or revoked prior to that date.

PLANT NO.	NAME	ADDRESS
23 C 77 C 71 C 82 C 22 C 12 C 81 C 75 C 87 C	W. H. Allen & Son Captain Faunce Seafood Gwynns Island Seafood, Inc. Kennard's Crab Bar Nandua Seafood Co. Rappahannock Oyster Co. Russell's Crabs George D. Spence & Son Tri-County Seafood Co.	Gwynn Montross (Nomini) Grimstead Deltaville Hacks Neck Kilmarnock (Byrdton) Portsmouth Quinby Urbanna (Butylo)
43 C	York River Seafood, Inc.	Hayes (Perrin)

Other plants will be listed in the MRI BULLETIN as they are certified. For a complete list of Virginia plants, write in care of the Information and Education Department, VIMS.

\*Prepared by members of the Tri-State Seafood Committee as an aid to seafood buyers in locating certified crab meat suppliers.



MARINE RESOURCE INFORMATION BULLETINS are prepared and distributed free of charge by the Information and Education Department, Virginia Institute of Marine Science, Gloucester Point, Virginia 23062, as part of a Sea Grant Advisory Services project under P.L. 89-688. Purpose is to inform on matters relating to use, development and replenishment of marine resources, including scientific studies, technological advances, legislation and problems. Although the contents have not been copyrighted and may be reprinted freely, reference to source is appreciated. Anyone wishing to receive Bulletins regularly should write in care of the Institute. References to trade names of commercial products do not imply endorsement by VIMS.

Dr. William J. Hargis, Jr., VIMS Director; David Garten, Editor